

California Woods 2B

California Woods 2B, Lumpkin, Georgia 31821



Mike Matre, ALC, RF, ACF 229- 869-1111 mikem@saundersrealestat<u>e.com</u>



Sale Price	\$384,000
------------	-----------

Offering Summary

Acreage:	147 Acres
Price / Acre:	\$2,612
City:	Lumpkin
County:	Stewart
Property Type:	Land Investment, Timberland

Property Overview (SEE MORE DETAIL AT OUR WEBSITE)

The \pm 147 acre California Woods 2B tract is a great affordable hunting and timber property, with some of the prettiest mature oak and mixed hardwoods in Stewart County GA, providing prime turkey and deer habitat. Additional contiguous tracts are available for a total offering \pm 803 acres (See California Woods 1A, 1B, & 2A in addition to 2B). Final Division lines are negotiable. The \pm 640 acre California Woods East tract (3A & 3B) recently sold in one transaction and is no longer available.

In addition to the \pm 98.0 acres of mature timber on 2B, there are several loblolly pine stands planted in 2016 & 2018 totaling \pm 44.0 acres, and 5 existing wildlife openings. Two of the five openings are planted food plots, and the other three are ideal as is with feeders, or with light site prep they can be planted as well. Situated on mostly rolling topography with some steep and flat areas and \pm 240' in elevation change, the terrain makes for an aesthetic and intriguing property with awesome vistas. There are quality woods roads providing good internal access.



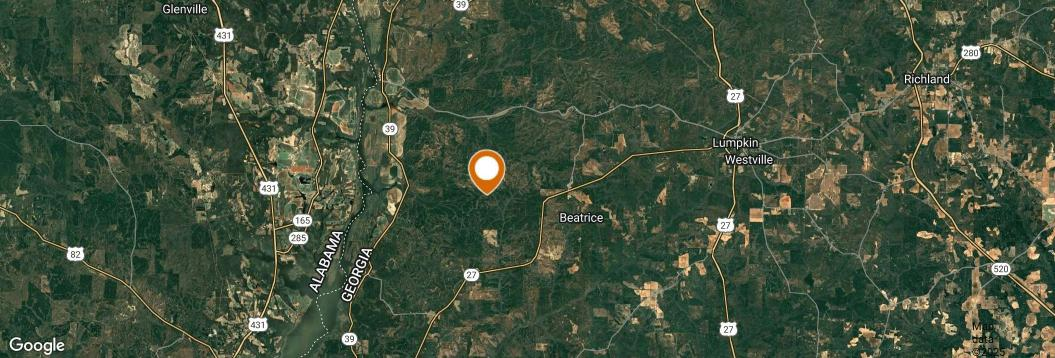
Specifications & Features

	Hunting & Recreation Properties		
Land Types:	Land Investment		
	Timberland		
Uplands / Wetlands:	\pm No wetlands (based on Federal Wetlands Map).		
Soil Types:	Mostly Nankin-Cowarts-Maubila complex. Mostly 15 to 45 percent slopes.		
Taxes & Tax Year:	± \$730. Property is in the Forest Land Protection Act, a temporary tax covenant.		
Zoning / FLU:	Ag		
Lake Frontage / Water Features:	0.6 miles of clear running creeks and 0.3 miles of drains (smaller creeks) ±.		
Road Frontage:	California Woods Road (± 0.6 miles)		
Nearest Point of Interest:	Providence Canyon State Park (Little Grand Canton); Lake Eufaula; Hannahatchee Wildlife Management Area		
Current Use:	Timber & hunting.		
Potential Recreational / Alt Uses:	Timber & hunting, hunting preserve, off grid living, conversion to fields, conservation, carbon.		
Land Cover:	Natural hardwood & pine, pine plantations, wildlife openings, small amount of cutover (± 2 ac). See timber map.		
Survey or Site Testing Reports:	Recent survey. Final division line will need surveyed		



Location & Driving Directions

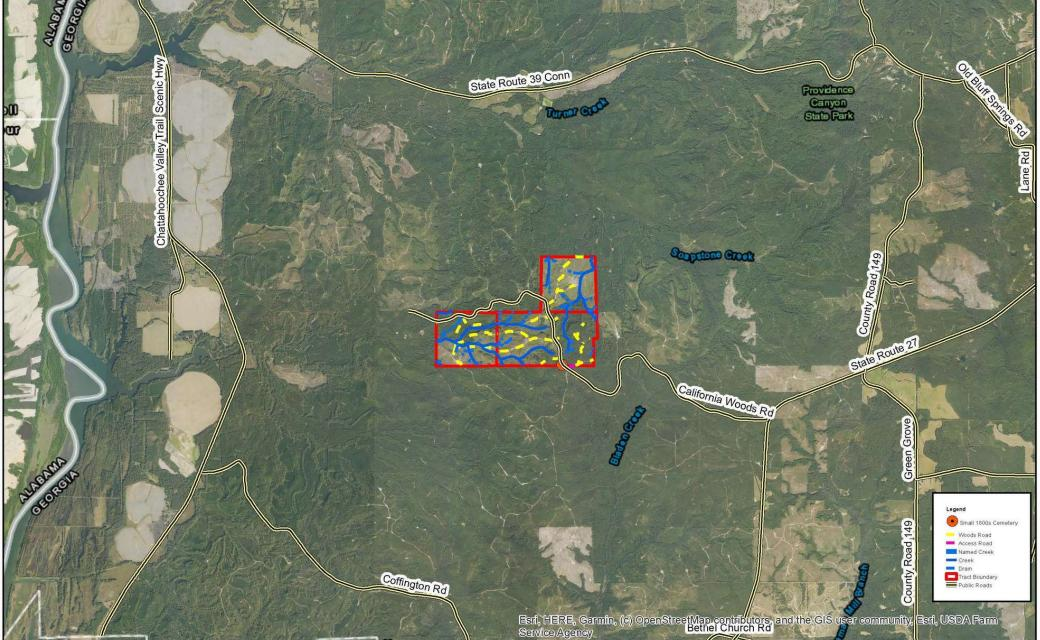
Parcel:	020 002
GPS:	32.0280808, -84.9683245
Driving Directions:	From GA 27 travel 2.8 miles up California Woods Rd
Showing Instructions:	Contact listing broker





California Woods West (Tracts 1A, 1B, 2A, & 2B) ± 803 Total Acres Stewart County, Georgia





Disclaimer: Map boundaries, acres, timber descriptions, and all other map data is not guaranteed. The map is not a survey plat. Mapped in ArcMap 10.5 GIS mapping software. Polygon (stand) acres are gross acres, unless otherwise indicated. Pltn PreMerch = Planted Loblolly, Pre-Merchantable Nat = Natural Timber UPLb = Uland Planted Loblolly Pine Stand Labels: Top Label is Year Established & Type, Bottom Label is Acres ±. 1950 is an arbitrary estimate of mature timber establishment date.

0 0.5 1 Miles

1 inch equals 1 miles 1:63,360 1 in = 5,280 feet

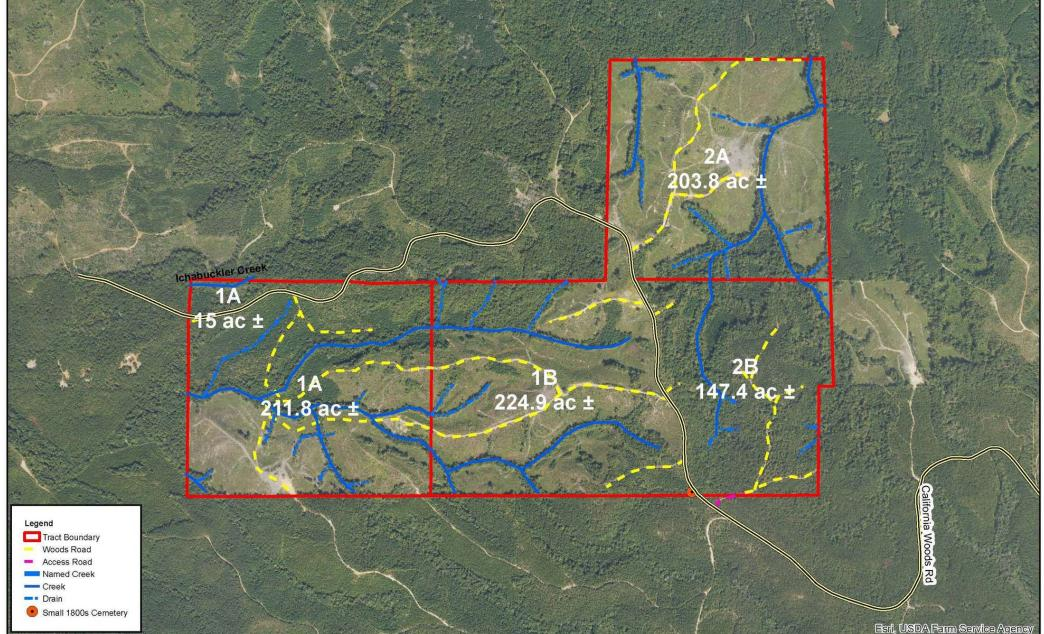
www.matreforestry.com Albany GA 229-639-4973

Date: 4/11/2025



California Woods West (Tracts 1A, 1B, 2A, & 2B) ± 803 Total Acres Stewart County, Georgia





Disclaimer: Map boundaries, acres, timber descriptions, and all other map data is not guaranteed. The map is not a survey plat. Mapped in ArcMap 10.5 GIS mapping software. Polygon (stand) acres are gross acres, unless otherwise indicated. Pltn PreMerch = Planted Loblolly, Pre-Merchantable Nat = Natural Timber UPLb = Uland Planted Loblolly Pine Stand Labels: Top Label is Year Established & Type, Bottom Label is Acres ±. 1950 is an arbitrary estimate of mature timber establishment date.

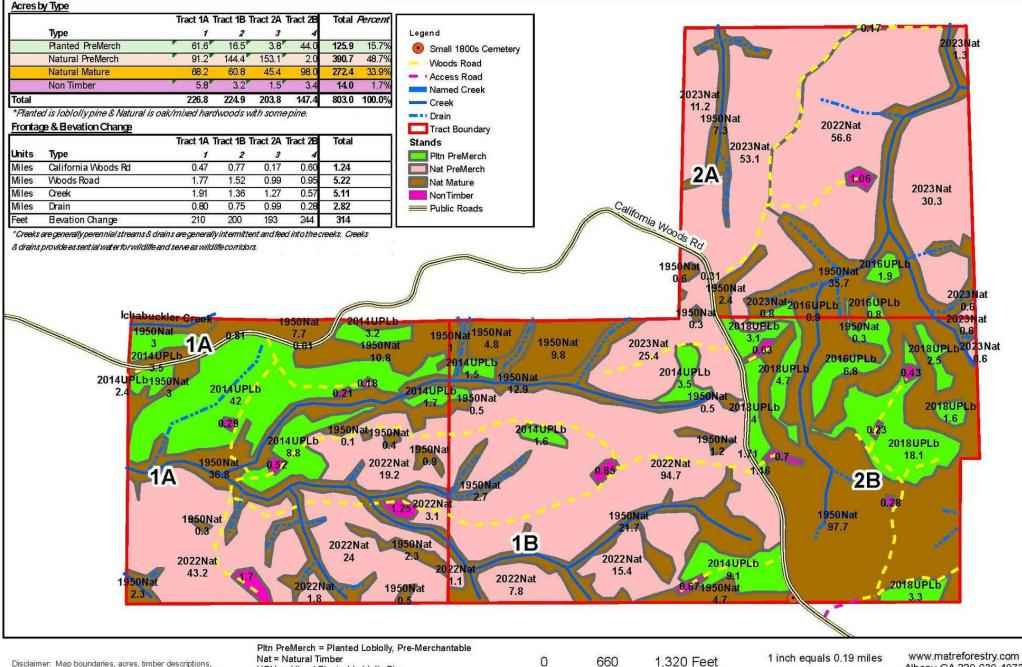
0 660 1,320 Feet

1 inch equals 0.25 miles 1:15,840 1 in = 1,320 feet www.matreforestry.com Albany GA 229-639-4973 Date: 4/11/2025



California Woods West (Tracts 1A, 1B, 2A, & 2B) ± 803 Total Acres **Stewart County, Georgia**





and all other map data is not guaranteed. The map is not a survey plat. Mapped in ArcMap 10.5 GIS mapping software. Polygon (stand) acres are gross acres, unless otherwise indicated.

UPLb = Uland Planted Loblolly Pine Stand Labels: Top Label is Year Established & Type, Bottom Label is Acres ±. 1950 is an arbitrary estimate of mature timber establishment date.

660

1:12,000 1 in = 1,000 feet

Albany GA 229-639-4973 Date: 4/15/2025

California Woods 1A 1B 2A 2B Stewart County, Georgia, 803 AC +/-

Stream







The information contained herein was obtained from sources deemed to be reliable. Land id™ Services makes no warranties or guarantees as to the completeness or accuracy thereof.

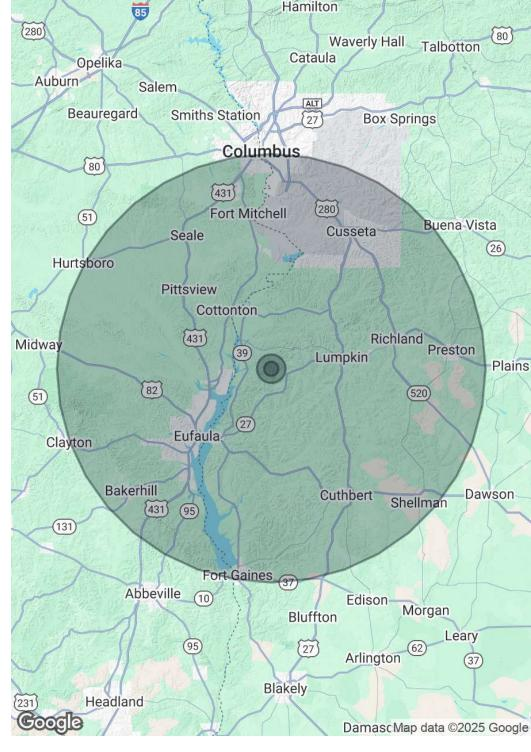
DEMOGRAPHICS MAP & REPORT

Population	1 Mile	2 Miles	30 Miles
Total Population	0	0	79,470
Average Age	40	40	38
Average Age (Male)	37	37	37
Average Age (Female)	47	47	39

Households & Income 1 Mile 2 Miles 30 Miles

Total Households	0	0	30,249
# of Persons per HH	0	0	2.6
Average HH Income	\$47,574	\$47,574	\$67,699
Average House Value	\$123,564	\$123,564	\$166,344

Demographics data derived from AlphaMap





ADVISOR BIOGRAPHY



Mike Matre, ALC, RF, ACF

Senior Advisor mikem@saundersrealestate.com Direct: **877- 518-5263 x464** | Cell: **229- 869-1111**

Professional Background

Mike Matre, ALC, RF, ACF is a Senior Advisor at Saunders Real Estate in Thomasville, Georgia.

Mike currently lives in Leesburg, Georgia with his wife, Joy, and their daughters. Leesburg is located in the heart of Southwest Georgia where land is always in high demand thanks to great wildlife, wildlife habitat, outdoor recreation opportunities, location near the Gulf & Atlantic coasts, soils, water, and markets for timber and agriculture products. Mike grew up in Southwest Georgia in the city of Albany.

Mike specializes in land sales, land acquisitions, land management, land development, land investment analysis, timber sales and appraisal, and complete forestry services. He also runs his own forestry business through Matre Forestry Consulting, Inc., which he founded in 1999.

Mike holds a real estate broker license and a forestry license in Georgia and Alabama. He is also an Accredited Land Consultant, a member of the Association of Consulting Foresters, and a member of the Society of American Foresters. Throughout his career, Mike has become a recipient of the Realtors Land Institute Apex Award, a recipient of the UGA Bulldog 100 Award, and a recipient of the Society of American Foresters Award of Excellence in Forestry. He has a Bachelor of Science in Forest Resources and a Minor equivalent in Real Estate/Business from the University of Georgia. Mike is also an officer at Americus Baptist Temple church.

education

1996 Graduate of the University of Georgia Warnell School of Forestry (BSFR)

- $\boldsymbol{\cdot}$ Minor Equivalent in Business/Real Estate from the University of Georgia.
- 1990 Graduate of Westover High School in Albany, Georgia

Memberships

- The Association of Consulting Foresters
- The Society of American Foresters
- The Realtors Land institute Accredited Land Consultant

Saunders Real Estate 203 E Monroe St. Thomasville, GA 31792 229.299.8600



ONE OF AMERICA'S BEST BROKERAGES

AMERICA'S BEST BROKERAGES

Best Brokerages

REALTORS® Land Institute APPE AWARDS Sponsored by The Land Report 2022 Top Twenty National Producer

APEX 2022 Top National Producer



Most Influential Business Leaders



Largest Commercial Real Estate Brokers in Tampa Bay Inc. 5000 Regionals FLORIDA

Ranked 210 on Inc. 5000 Regional List



For more information visit www.saundersrealestate.com

Headquarters

1723 Bartow Road Lakeland, FL 33801 863.648.1528 Orlando

605 E Robinson Street Suite 410 Orlando, FL 32801 407.516.4300 356 NW Lake City Avenue Lake City, FL 32055 352.364.0070

North Florida

203 E Monroe Street Thomasville, GA 31792 229.299.8600

Georgia

Arkansas

112 W Center St, Suite 501 Fayetteville, AR 72701 479.582.4113

